



Massachusetts Institute of Technology Engineering Systems Division

### **ESD Working Paper Series**

# Challenges and Opportunities in Implementation of the Future California Rail Network

### Samuel Levy

Co-President, MIT Transportation Club Master of Science, Transportation Massachusetts Institute of Technology, Class of 2015 Cambridge, MA Email: samlevy@alum.mit.edu

### A. Awadagin Faulkner

B.S. in Civil Engineering Candidate Massachusetts Institute of Technology Cambridge, MA Email: afaulkner@mit.edu

### Joseph M. Sussman

JR East Professor of Civil and Environmental Engineering and Engineering Systems Massachusetts Institute of Technology Cambridge, MA Email: sussman@mit.edu

Submitted to the 95th TRB Annual Meeting

ESD-WP-2015-10

August 2015

esd.mit.edu/wps

1				<b>TRB 16-4398</b>						
2										
3	Challenges and Opportunities in Implementation of the Future California Rail Network									
4										
5	Submitted to the 95th TRB Annual	Meeting by:								
6										
7	Samuel Levy (Corresponding Authority)	,								
8	M.S. in Transportation, Massachuse	<i>v</i>	0.							
9	Current affiliation (at the time of publication): Analyst, Hawaiian Airlines									
10	Email: <u>samlevy@mit.edu</u>									
11										
12	A. Awadagin Faulkner									
13	B.S. in Civil Engineering Candidate, Massachusetts Institute of Technology									
14	Phone: (469) 226-6802									
15	Email: <u>afaulkner@mit.edu</u>									
16										
17	Joseph M. Sussman									
18	JR East Professor of Civil and Environmental Engineering and Engineering Systems									
19	Massachusetts Institute of Technology, 1-163,									
20	77 Massachusetts Avenue, Cambridge, MA, 02139									
21	Phone: (617) 253-5430									
22	Email: <u>sussman@mit.edu</u>									
23										
24	Word Count	5000								
25	Text (incl. abstract and references):	5989								
26	Abstract	162								
27	Text	5378								
28	References	449								
29	Tables: 2 x 250	500								
30	Figures: 4 x 250	<u>1000</u>								
31	Total:	7489	_							
32	Submission Date:	August 1, 2015	)							
33	Variation Datter Ditter Ditter	Turfur (		A 11						
34	Keywords: Railways, Railway Polic	cy, Infrastructure	Access, Capacity	Allocation						

#### 1 Abstract

2 The California High-Speed Rail Authority (CHSRA) adopted a "blended system" at the northern 3 and southern termini of the planned first phase of its high-speed rail line. In this blended operation, the high-speed rail line will share track and other infrastructure with commuter. 4 5 intercity, and freight rail. However, the lack of common infrastructure among rail modes and the 6 financial and organizational challenges associated with building that common infrastructure and 7 capacity allocation in California present challenges for the implementation of high-speed rail via 8 a blended system in the state. This paper reviews the blended system and discusses the level of 9 cooperation and coordination necessary between host railroads/agencies and the high-speed rail 10 tenant operator. Sharing track comes with challenges for all participating railroad operators and often requires coordination between heterogeneous rail traffic. However, costs can be reduced 11 12 compared to dedicated track. How blended service is carried out will impact state and local 13 agencies, railroad owners and operators, and customers across the California rail network.

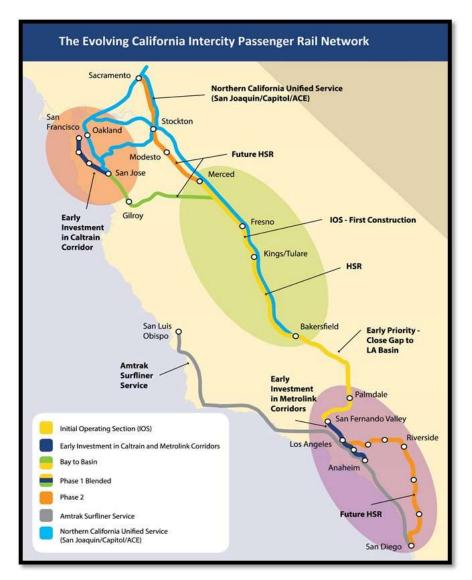
#### 1 INTRODUCTION

2 The underlying motivation for this work is to share the challenges and the vision for the 3 implementation of high-speed rail under shared-use conditions in California. In 2012, as a cost-4 control measure and in response to local opposition in the San Francisco Bay Area, the 5 California High-Speed Rail Authority (CHSRA) adopted a "blended system" at the north and 6 south ends of the planned first phase of its high-speed rail line. In this blended operation, the 7 high-speed rail line will share track and other infrastructure with commuter, intercity, and freight 8 rail on the 50-mile Peninsula Corridor in Northern California and on 50 miles of right-of-way 9 between Burbank, Los Angeles, and Anaheim in Southern California. This paper provides a 10 review of the blended system and discusses the challenges and opportunities associated with the level of cooperation and coordination necessary between host railroads/agencies and the HSR 11 12 tenant operator.

13 Though the CHSRA has existed since 1996, the concept of a high-speed link connecting 14 San Diego, Los Angeles, San Francisco, and Sacramento did not significantly move forward 15 until 2008. In that year California voters passed Proposition 1A, which allocated \$9.95 billion in 16 bond funds for high-speed rail (90% of funds) and local associated rail improvement projects 17 (10% of funds) across the state (1). Federal funds including American Recovery and 18 Reinvestment Act (ARRA) add approximately \$2.5 billion to the project (2). According to the 19 latest business plan issued by the CHSRA, the initial operating segment between Merced, 20 California and Burbank, California will cost \$31 billion (2). The first phase of the project, between San Francisco and Los Angeles, to be completed by 2028, will cost \$68 billion; to this 21 22 end, the CHSRA is pursuing private investment that will be partially repaid by fare revenues 23 (ibid).

The high-speed rail system will share right-of-way and often the same track with four right-of-way owners other than the CHSRA itself. They include the BNSF Railway between Anaheim and Los Angeles, the Southern California Regional Rail Authority (SCRRA) between Los Angeles and the San Fernando Valley, the Peninsula Corridor Joint Powers Board (PCJPB) between San Jose and southern San Francisco, and the Transbay Joint Powers Authority (TJPA) for the northernmost 1.3 miles of the system between southern San Francisco and the new downtown San Francisco Transbay Transit Center (See FIGURE 1).

31 These shared corridors are high-value corridors for both the host railroads and the 32 CHSRA. The PCJPB's Peninsula Corridor is one of the busiest commuter rail corridors in the 33 country, and the TJPA's extension into downtown San Francisco will increase ridership on the commuter rail line (Caltrain). In Southern California, the San Fernando Valley to Burbank 34 section of SCRRA's right-of-way carries two of SCRRA's commuter rail lines (Metrolink) as 35 well as Amtrak California's Pacific Surfliner and Amtrak's Coast Starlight. Lastly, the San 36 37 Bernardino subdivision, owned by BNSF Railway, is a vital link between the Los Angeles/Long 38 Beach port complex, BNSF's Hobart Intermodal Yard, and the railway's "Southern Transcon" 39 mainline between Southern California and Chicago.



### 2 FIGURE 1 California Passenger Rail Network

This paper takes the view that since the high-speed rail line is operating on these shared corridors, and not in a dedicated right-of-way, California needs to take a "top-down" approach to high-speed rail implementation, asking "what do we want as a state and how do we get there?" rather than a bottom-up approach which asks "how does this part of the system need to work for high-speed rail to be successful?" We will discuss how implementation choices will impact agencies, railroad operators, and customers across the California rail network.

9

### 10 LITERATURE REVIEW

11 In our literature review, we review papers regarding collaboration between transportation 12 agencies which can lead to cross-modal integration, capacity pricing and allocation on shared rail 13 corridors such as the Northeast Corridor (NEC) and California, and finally specific network

14 planning in California.

### 1 Collaboration between Transportation Agencies

The body of literature discussing collaboration between transportation agencies is limited. Literature regarding how to achieve collaboration is also underdeveloped (3). Currently, the state of relationships between transportation agencies in California presents challenges for the implementation of high-speed rail in the state.

6 7 Collaboration between agencies is critical for the efficient and effective management of 8 transportation systems. However, as funding concerns and litigation slow the process of 9 implementing high-speed rail in California, the level and effectiveness of future multi-10 jurisdictional and multi-organizational cooperation in the state remains unknown. Meyer et al. define collaboration as a process which "involves understanding the need for collaboration, 11 12 identifying common goals, putting in place common communication strategies, and using 13 feedback mechanisms that allow for collaboration strategies to be evaluated and modified over 14 time to respond better to changing decision-making demands" (3). Meyer et al. also offer 15 explanations for why collaboration occurs in the transportation sector. Reasons include the need 16 for multimodal or multijurisdictional responses to public needs, the coordination of institutions 17 to maximize the effectiveness of infrastructure investment and transportation system operational 18 efficiency, and the sharing of costs and risks associated with expensive and novel projects.

19

Meyer et al. present two contexts for collaboration: 1). improving the effectiveness of
 existing collaborative efforts and 2) understanding the dynamic nature of collaboration and how
 to influence its evolution (ibid).

23

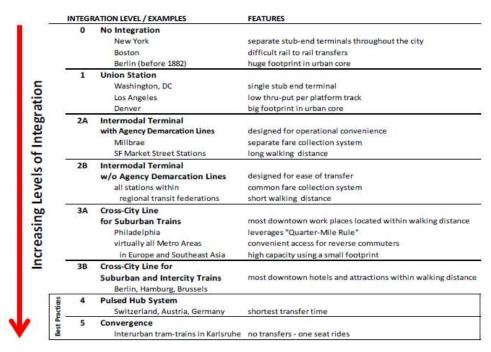
In defining collaboration as a process, Meyer et al. outline a detailed, sequential ten-step progression that assesses the quality of the evolution of a collaborative effort at each step with a series of questions that serve to build the foundation necessary to move forward in the process.

### 28 Modal integration at the "last-mile"

Effective collaboration between transportation agencies in California directly impacts the quality of service at the point where customers must switch to or from high-speed rail to or from other modes to complete their journeys. Reinhard Clever claims that institutional and regulatory barriers to integration are higher in the United States than in Europe or Asia (4).

In his 2013 TRB paper, Clever develops a "Six Stages of Integration" framework (see
 Figure 2) that categorizes existing public transportation systems by their level of modal and
 agency integration in an effort to optimize California high-speed rail.

Integration is important for two reasons, the first being the adverse effect of transfer penalties. The cost a passenger incurs in changing trains substantially reduces the utility of using rail as a transport mode. The second reason integration is important is that ridership falls sharply beyond a 400m radius of a station, a phenomenon Clever refers to as the "quarter mile rule;" and it is based on the willingness of travelers to walk (4).



### FIGURE 2 Clever's Six Stages of Integration; the CHSRA's blended system demands Level 4 (Pulsed Hubbing) or Level 5 (Convergence) Integration.

4

1

5 Clever then defines two types of integration: spatial and temporal. Spatial separation 6 relates to transferring between modes (e.g. HSR and commuter) and temporal integration relates 7 to achieving schedule coordination.

8 In the United States, the most integrated level of transportation planning is inter-modal 9 terminal with agency demarcation lines. Clever gives four reasons explaining why transportation 10 planning has not moved beyond this level:

- Weak Institutions: Individual transit agencies have the power to demand and obtain
   approval for their own stub-end terminals and no agency is required to adhere to a
   common regional fare system; there is no incentive to collaborate and share infrastructure
   (4).
- Division of Planning: The division of project planning into professional disciplines
   dealing separately with capital costs, operating costs, and environmental impacts causes
   one to lose sight of the system as a whole.
- Suboptimization: Project optimization is compromised by political decisions.
- Regulatory Challenges: The prevalence of passive safety measures over active safety measures (e.g. design for accident survivability and crashworthiness as opposed to accident avoidance and positive train control) in North America as regulated by the FRA leads to the need for various waivers to permit high-speed trains to run in the same corridor as other grades of train. Clever also argues that airport-style screening at HSR stations would reduce HSR's ability to "leverage synergies with local and regional transportation, greatly diminishing its potential".

#### 2 Capacity Allocation and Pricing on Shared Rail Corridors

Sharing track, when done properly, is an attractive option for both passenger rail agencies and freight railroads and increasingly common in the United States. However, sharing track also comes with challenges for all participating railroad operators. Sharing track often requires coordination between non-homogenous rail traffic. Rail capacity is not a fixed quantity; it depends on how the infrastructure is used. A rail line can accommodate much more homogenous traffic (same speed and stopping patterns) than a rail line with heterogeneous traffic.

10

The National Cooperative High Research Program Report 773 describes the current 11 12 method of adding service to shared rail corridors: "On corridors they own, freight carriers fully 13 control the technical assessment of the operations for proposed and existing shared-use territories 14 even when the passenger rail sponsor underwrites the cost of such analysis" (5). Freight 15 railroads operate national systems and are often concerned about "network impacts" that extend 16 beyond the reach of passenger rail service on a shared corridor. Sometimes the cost of lost 17 flexibility for freight railroad hosts is greater than the track access fees paid by the commuter rail 18 guest on the line.

19

In her dissertation, Maite Pena-Alcaraz notes how lack of capacity planning has made modification of Northeast Corridor services an extremely difficult exercise (6). On the Northeast Corridor, there are multiple operators and right-of-way owners, not unlike California. However, long-standing bilateral agreements means that some guest railroads are paying access charges that do not reflect the cost of maintaining infrastructure. Also, these bilateral agreements make it difficult to make service adjustments since train timetables are negotiated on a local level rather than on a corridor- or system-wide basis.

### 28 California Rail Network Service Planning29

30 In the spirit of the blended system (in which high-speed rail coexists with conventional 31 services), Ulrich Leister applies what he describes as a "Swiss Approach" to high-speed rail in 32 California by emphasizing a lean construction approach that features a high-speed "trunk" in the 33 middle of the state connecting to major transfer stations that serve the metropolitan areas of San 34 Francisco and Los Angeles (7). Leister proposes an approach that moderately increases travel 35 time between California's major metropolitan areas, but also (according to Leister's own 36 estimates), greatly reduces the project's overall cost. Ross Maxwell, in his 1999 TRB paper, also 37 emphasizes the Swiss strategy of timed transfers and provides a conceptual schedule map for 38 Northern California operations with a San Jose hub (8). Writes Maxwell, "Like the Swiss, North 39 Americans need build only what is needed, but they should build what is truly needed to develop 40 a fully integrated system. To build only to meet the market on a corridor-by-corridor basis runs 41 the risk of underinvesting and thus failing to maximize the public good." Maxwell and Leister 42 both espouse the importance of cooperation and integration in their service planning for 43 California HSR.

44

Reinhard Clever presents the San Francisco Peninsula as a case study in the
 aforementioned integration paper. Clever proposes a rerouting of Caltrain through San

1 Francisco's Market Street Subway in San Francisco and suggests using underutilized commuter

rail tracks to bring HSR directly into San Francisco International Airport. Both of these
changes, according to Clever, will free up capacity at the Transbay Transit Center and allow

- 4 Caltrain access to downtown San Francisco.
- 5

6 Shuichi Kasuya, in his 2005 master's thesis, also discusses the opportunity for California 7 HSR to act as a commuter service at those major metropolitan areas (9). He suggests that the 8 low cost of rolling stock relative to the total cost of the infrastructure means that sharing rolling 9 stock for intercity and commuter service is "essential for efficient rail transportation." Kasuya 10 performs a case study of Metrolink's Antelope Commuter Rail Line in the Los Angeles basin 11 and concludes that for little additional cost, the HSR operator can increase profits by acting as a 12 commuter service and commuters can benefit up to a 50% travel time-savings.

- As far as research regarding the current plan for the blended system, the authors have not been able to find any further academic work. LTK Consulting produced a short feasibility study of the blended system in 2012 and concluded that the system is in fact feasible; however, we contend that the report did not fully explore the implications of the blended system that we will explore later in this paper.
- 19

# 20 SPECIFIC CALIFORNIA INFRASTRUCTURE OWNER IMPLENTATION 21 CHALLENGES

22 In this section, we examine the specific challenges facing each agency and the infrastructure that

23 they own and will share with California HSR. Figure 3 shows a schematic of the HSR corridor,

- 24 the various right-of-way owners, and the tenant operator railroads on each part of the corridor.
- 25

Station or Junction	HSR Milepost	Segment Length	ROW Owner	Non-HSR Operators
San Francisco Tranbay Transit Center	0	_		
		1.3 miles	TJPA	Caltrain
San Francisco 4th and King Station	1.3			
		42.7 miles	PCJPB*	Caltrain, Freight**
UP Coast Line Junction	44			
		7 miles	PCJPB*	Caltrain, Freight**, Amtrak, ACE
San Jose Diridon Station	51			
		385 miles	CHSRA	(None)
Burbank Station	436			
		13 miles	SCRRA*	Metrolink, Freight**
Los Angeles Union Station	449			
		22 miles	BNSF	Metrolink, Freight**
Fullerton Junction	471			
		5 miles	SCRRA*	Metrolink, Freight**
Anaheim Regional Transit Center	476			

\*PCJPB operates Caltrain, SCRRA operates Metrolink \*\*Freight includes BNSF and/or Union Pacific RR

1

# FIGURE 3 HSR Corridor Owners and Operators; HSR will be a "tenant" nearly 20% of the Phase 1 line

4

### 5 Peninsula Corridor Joint Powers Board

6 The 51.5-mile Peninsula Corridor between San Francisco and San Jose is poised to become the

7 West Coast's premier example of a shared-use corridor. Five operators already use the

8 corridor—Caltrain, Union Pacific, Amtrak, Amtrak California's *Capitol Corridor*, and the

9 Altamont Commuter Express (ACE). In 2012, the PCJPB and the CHSRA announced that the

10 corridor, with minimal new construction of track-miles, would serve both high-speed rail and

11 Caltrain commuter rail services when high-speed rail comes on-line in 2028 (2).

12

13 An improving Bay Area economy coupled with "Baby Bullet" limited-stop service that debuted

14 in 2004 and cut travel times between San Francisco and San Jose to less than 60 minutes has

15 fueled a Caltrain ridership boom in the last decade. The PCJPB's electrification project—

partially funded by the CHSRA--will allow trains to accelerate and decelerate faster than the
 current diesel fleet; this will enable Caltrain to serve more stations with the same commute time.

Per the environmental impact report and the authors' calculations, service to local (non-Baby

Bullet) stations will increase 50% while Baby Bullet stations will see increases of 33% (10). By

20 reducing last-mile connections, this service plan should relieve some of Caltrain's bicycle

21 crowding challenges, but could also drive overall ridership demand. Caltrain has the highest on-

board bicycle usage of any transit agency in the United States; 83% of the bicyclists use a Baby

23 Bullet stop as part of their commute (10). This has led to Caltrain trading seats for bike capacity

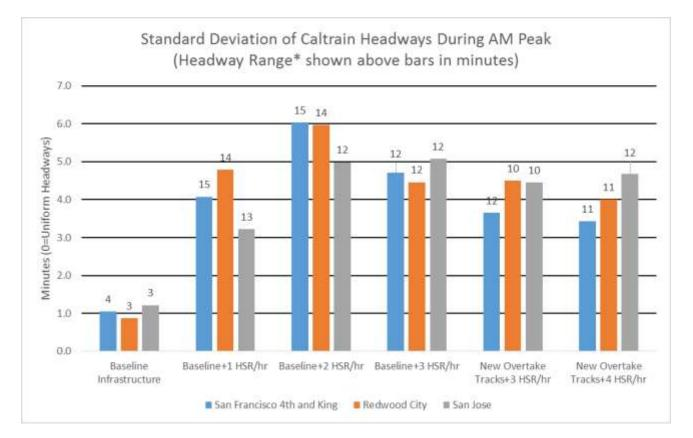
to ameliorate some of the "bumping" that occurs when there is no space for bicyclists on board.

25 There may be bike-averse riders who have been driving their cars between San Francisco and

their Peninsula destinations; with rail service that brings riders "close enough" to their origins or
 destinations, it is probable that a certain degree of mode-shift to Caltrain will occur.

In 2012, the PCJPB commissioned a feasibility study regarding blended Caltrain and
high-speed rail service. The study, performed by LTK Engineering, concluded that, while the
system is feasible, Caltrain service quality deteriorates quickly with the addition of one HSR
train to the line (see Figure 3). Furthermore, Caltrain has, in the past, expressed a desire to run
up to 10 trains per hour on its line, but according to LTK, HSR would limit Caltrain to six trains
per hour (*11*).

10



11

## FIGURE 4 Impact of Blended Service on the Peninsula. Caltrain headway range is defined as the difference between maximum and minimum scheduled headways

14

Freight service still has a small, yet significant presence on the Peninsula Corridor. 15 Together, the ports of Redwood City and San Francisco are working with the local freight trade 16 group, the Seaport Industrial Association, to ensure continued freight rail service between San 17 18 Francisco and San Jose (12). A 1991 agreement between Union Pacific and PCJPB helps to 19 secure this continued use: Union Pacific "reserves the perpetual right of access to and from and use" of the corridor (13). Furthermore, Union Pacific is guaranteed one 30-minute window 20 21 between 10:00 A.M. and 3:00 P.M. each day to run freight trains on each of the northbound and 22 southbound tracks (ibid). Between midnight and 5:00 A.M., one main track is reserved for

1 freight use. Union Pacific will likely be reluctant to abandon their rights on the corridor and the

2 planned high-speed rail headways will likely interfere with the freight railroad's right to the

3 track. Whether or not high-speed rail and Caltrain find a way to co-exist with Union Pacific,

4 freight service on the Peninsula will play an important role in the corridor's future.

5 6

7

8

### Transbay Joint Powers Authority

9 If an electrified corridor draws commuters to Caltrain because of its more comprehensive

10 coverage for last-mile commuters, then the Downtown Extension (DTX) to the Transbay Transit

11 Center (TTC) project should draw even more riders to the rail system. Though the project is

12 delayed due to a current funding gap, the most recent scheduled date of completion (scheduled as

13 of 2014) was in 2024, well ahead of high-speed rail's expected arrival in 2029. While the

14 current Caltrain San Francisco terminal is well connected to transit, it is over a mile from the

15 city's downtown financial district. Whether riders make their terminal-to-workplace connections

16 via transit, bicycle, or on foot, the transfer requires a non-trivial amount of time (Transbay 2001).

17 We conducted a GIS buffer analysis and concluded that there are more jobs located within  $\frac{1}{4}$ 

18 mile of the Transbay Transit Center than all other Caltrain stations combined (See Table 1).

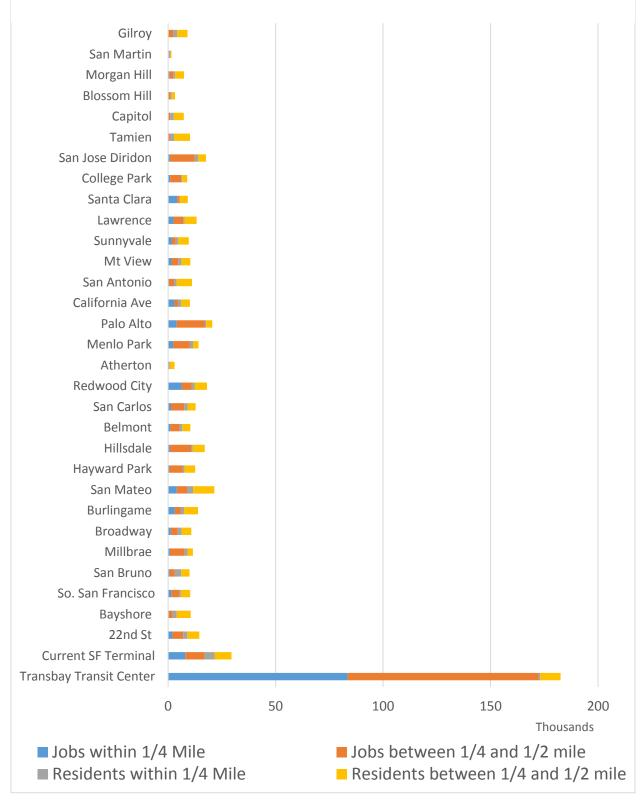


 TABLE 1: Residents and Jobs within 1/4 mile and 1/2 mile of Caltrain stations

1 Source: Author's GIS Analysis, 2010 US Census Data

1 The ability of California HSR to attract business travelers and commuters will depend, 2 not only on its travel speed, but also its frequency. Ryan Westrom, in his 2014 thesis, finds that 3 "The combination of high-speed and appropriate frequency will result in a service that is most 4 advantageous, and thus competitive, for a trip of the right distance" (14). For high-speed rail 5 service, much like the airline sector, frequency helps reduce schedule displacement between 6 trains. Schedule displacement is the perceived "wait time"; for example, a traveler that ideally 7 would depart at noon, but instead departs on a 12:45pm plane or train has a schedule 8 displacement of 45 minutes. Herein lies HSR's competitive advantage. Because the marginal 9 cost of adding rail service is much less than the marginal cost of an additional flight (rail's fixed 10 costs are higher than those of airlines), rail can support much higher frequencies than air even if railcars are not as full (in general, rail can run profitably with a lower load factor, that is, percent 11 12 of seats occupied). Furthermore, in short-haul markets like California, frequency is more 13 important than it would be in long-haul markets because the ratio of passenger wait time to travel 14 time is much higher. Given its competitive conditions, California high-speed rail will divert 15 business travelers from air and be successful only if it can provide reliable frequency into and out 16 of its San Francisco and Los Angeles termini during peak travel times.

17

18 On the Peninsula Corridor, San Francisco should be a very lucrative hub for a high-speed 19 rail operator given its attractiveness to high-yielding business traffic. The Transbay Transit 20 Center will be located in a dense downtown core with excellent transit connections to Oakland 21 and the East Bay via BART as well as Marin County via frequent express bus service across the 22 Golden Gate Bridge. In his thesis, Westrom states that "any city, regardless of its distance from 23 a metropolitan area, can move into the commutable realm of a central city if the travel time 24 resulting from a HSR improvement moves to below one hour" (14). Because of the Transbay 25 Transit Center's central location within San Francisco, cities like Gilroy and Merced (79 miles 26 and 130 miles from San Francisco, respectively) become reasonable commutes for commuters 27 living and working in San Francisco. San Francisco's six-track HSR and Caltrain terminal will 28 mean that the operators will be competing both temporally and spatially at peak times for high-29 value infrastructure; a significant challenge from a capacity pricing and allocation perspective.

30

31 At the time of this writing, according to the authors' conversations with CHSRA, the TJPA 32 will retain ownership of the Transbay Transit Center and Downtown Railroad Extension (or the 33 private partner should the project proceed as a public-private partnership). This is essentially a 34 vertically separated railway system in which the infrastructure owner (the TJPA) is separate from 35 the railway operators (Caltrain and high-speed rail). Using the same methodology from the 36 author's past TRB paper, Analyzing the Financial Relationship between Railway Industry Players in Shared Railway Systems: The Train Operator's Perspective, we find that the HSR 37 38 operator will likely have a much higher willingness to pay for access to the terminal than 39 Caltrain, not to mention a state's worth of stakeholders rather than the three counties that 40 Caltrain serves (15). However, the high-speed operator will need access to PCJPB's (Caltrain's) 41 Peninsula Corridor in order to access the Transbay Transit Center.

42

### 43 The Southern California Regional Rail Authority

44

45 The Southern California Regional Rail Authority (SCRRA), another California joint powers

46 authority, is responsible for the planning, design, and operation of Metrolink, the largest

commuter rail service in Southern California. Governed by representatives from the six counties in which it operates—Los Angeles, Orange, Riverside, San Bernardino, San Diego, and Ventura, SCRRA operates Metrolink services on a 512-mile network. However, Caltrain continues to have higher annual ridership on its Peninsula Corridor, which is 1/10 of the size of the Metrolink network [2]. Metrolink carries fewer passengers for several reasons. First, jobs and housing in the region are not as concentrated around stations as they are on the Peninsula; last-mile transit connections are a challenge for many riders. Secondly, Metrolink's schedules provide less

8 service frequency than Caltrain—its relatively minimal "reverse commute" service makes it an
9 unattractive service for commuters travelling away from downtown Los Angeles in the morning.

10 Finally, because Metrolink runs a majority of its trains on a network owned by freight railroads

- 11 (a significant portion of which is single-tracked), delays create reliability challenges.
- 12

As part of their new business plan in 2012, the CHSRA chose to pursue a blended system in Southern California as well (2). As in Northern California, freight rail will remain on the

15 corridor. At the time of this writing, this blended system runs approximately 50 miles from

- 16 Burbank through to Los Angeles Union Station and on to Anaheim's newly-built Anaheim
- 17 Regional Transportation Intermodal Center (ARTIC) (2). Currently, electrification in Southern
- 18 California is solely for high-speed rail. Metrolink and Amtrak California have no plans to

19 electrify their systems. From 2022 to 2028, riders would transfer from high-speed rail at

20 Burbank to diesel-powered trains for the ride southward to Los Angeles and Anaheim. When the

21 CHSRA completes Phase 1 in 2028, HSR trains would share tracks, but not stations, with

22 Metrolink and the Pacific Surfliner south through Los Angeles and onwards towards ARTIC.

23 Metrolink and the Surfliner, though, would continue conventional rail operation, though possibly 24 at higher speeds than today (2).

24

### 26 The BNSF Railway

Southern California is a rail transportation hub for both freight and passenger services. Because of the importance of the Ports of Los Angeles and Long Beach, both BNSF and Union Pacific have large rail yards and intermodal facilities in the region. Unlike in Northern California, where freight is a tenant, in Southern California, between Los Angeles and Anaheim, the freight operator—specifically BNSF—is an owner. Furthermore, this subdivision is vital to BNSF as it is a link between the Ports of Los Angeles/Long Beach and its sprawling Hobart Intermodal

33 Yard. Before any kind of blended service expansion gets implemented in Southern California,

34 the needs of the BNSF Railway will have to be addressed.

35

### 36 IMPLICATIONS OF IMPLEMENTATION CHALLENGES

37

# Cost considerations mandate the Blended System on the Peninsula, but it is currently infeasible to operate

40

41 The 2012 CHSRA Business Plan suggests a different system than the one put forth in the 2008

42 bond measure—with travel time of 30 minutes between San Francisco and San Jose as well as 5-

- 43 minute headways. The HSR operator and Caltrain will be competing for track access and access
- 44 to the downtown San Francisco terminal. The blended operations feasibility analysis performed
- 45 by LTK shows that Caltrain will likely have limited access to its most important station and that
- 46 the HSR operations create uneven headways on the corridor. Furthermore, without constructing

1 passing tracks on the mid-peninsula section, CHSRA can only operate two trains per hour, per

direction into the terminal. Separate stations for HSR up and down the Peninsula will make it
 difficult for passengers to "interline" or use both systems as envisioned in the 2012 CHSRA

4 Business Plan describing blended service.

5 Caltrain has shared aspirations of 10 trains per hour, per direction on the corridor, while 6 the CHSRA has planned in the past service frequency as high as eight trains per hour per

7 direction (16). The LTK engineering study reported that six Caltrain trains per hour was feasible

- and four HSR trains was possible only with significant construction. Constructing the passing
   tracks for Baby Bullet service required weekend shutdowns of the Caltrain system for two years.
- This means that once a high-speed operator is running revenue service along with increased
- 11 Caltrain service, performing track construction to expand capacity on the line or in the Transbay
- 12 Transit Center will pose significant challenges. However, a renewed dedication to blended
- 13 operations is beginning to develop with the current discussion on Caltrain's new electric
- equipment; CHSRA and Caltrain need to keep this momentum while moving towards a sharedsystem.
- 16

### 17 The phased approach at Burbank has system-wide consequences

18 The CHRSA's plan of terminating service at Burbank from 2022 to 2028 before extending

19 service to Anaheim and Los Angeles poses a risk. Transferring to conventional diesel service

20 from Burbank to Los Angeles and Anaheim will add a non-trivial amount of time in addition to a

- 21 perceived "transfer penalty" (See Table 2). There are also costs associated with operating a
- 22 temporary terminal station. Maintenance and baggage transfer facilities will be necessary, and

23 because a Burbank station has low transit connectivity, there is potential for transit-averse land-

24 use patterns such as large parking structures. Furthermore, the relative lack of access from the

southern portion of the Los Angeles Basin might initially crimp ridership and revenue. Either a

26 private investor or the CHSRA (i.e. the State) itself will have to fund the cost of additional time

- 27 for ridership and revenue to materialize after completion of the section between Anaheim and
- 28 Los Angeles (planned for 2028).
- 29

### 30 TABLE 2 Travel time via conventional rail (Source: SCRRA, Author's Calculations)

Burbank to:	Distance	Best Travel Time	Avg. Speed	% trip time increase on top of a 158-minute San Jose-Burbank HSR trip <sup>b</sup>	% trip time increase on top of a 62-minute Fresno-Burbank HSR trip <sup>c</sup>
Los Angeles	13 miles	27 minutes	35mph	17%	44%
Anaheim	44 miles	65 minutes <sup>a</sup>	44mph	41%	105%

31 <sup>(a)</sup>Author used best time of Pacific Surfliner and Metrolink and subtracted lay-over time at Union

32 Station under assumption that run-through tracks would reduce this layover to 1-2 minutes.

- 33 <sup>(b)</sup> Using travel times from all-stop HSR train in 2014 Business Plan, Author assumes five-minute
- 34 transfer at Burbank and 100% on-time departures from Burbank
- 35 <sup>(c)</sup> In the 2014 Business Plan, the CHSRA schedules approximately 10 minutes travel time
- 36 between Burbank and Los Angeles after Phase 1 is complete
- 37
- 38

#### Freight will continue to be a key stakeholder in the north and south

3 4 Freight has a large presence in Southern California, and with the large port complex of Los 5 Angeles and Long Beach coupled with the low cost of long-distance rail freight transportation, rail freight volumes in the region continue to grow. The blended corridor in Southern California 6 7 will run across the BNSF's San Bernardino Subdivision from Hobart Yard near Union Station to 8 Fullerton. This corridor saw 45 freight trains per day in 2010 and is projected to see 90 freight 9 trains per day in 2035 (17). The line from Burbank to Union Station is owned by SCRRA, but 10 Union Pacific also operates about 10 trains per day on that section of track enabled by trackage rights as it is the link between Los Angeles and the Central California coast (ibid). 11 12

13 The CHSRA's relationship with freight railroads will be important across the state, but it is on

- 14 these blended corridors that it is critical. On the Peninsula, freight operating windows will
- become increasingly valuable as the CHSRA tries to thread services into the corridor timetable.
- 16 In Southern California, rail goods movement is a vital part of the regional economy and high-
- 17 speed rail will operate on freight-owned infrastructure. Any decisions made regarding service on
- 18 the blended corridor in Southern California will need to have Union Pacific and BNSF at the

19 negotiating table. Negotiations for capacity with freight railroads can become contentious when

20 freight railroads feel that they are losing flexibility to run trains efficiently through their network

- 21 when necessary. However, if passenger rail can use freight infrastructure in a way that does not 22 impade freight trains from operating efficiently, freight railwords would stand to here fit
- impede freight trains from operating efficiently, freight railroads would stand to benefitfinancially from increased access charges.
- 24

### 25 CONCLUSIONS AND FURTHER RESEARCH

26

27 Rail capacity in California is already a scarce asset and the blended approach of the CHSRA 28 demands that capacity be used even more carefully than today. A "buffet" approach to capacity 29 in which operators schedule services unilaterally, or even bilaterally, is infeasible. In order to 30 avoid a situation similar to that on the Northeast Corridor, with complex bilateral agreements constraining a system-optimal timetable, California must devise a network-wide capacity 31 32 allocation mechanism. A top-down approach to service planning should dictate infrastructure 33 improvements to ensure quality system-wide performance for the commuter, interregional 34 traveler, high-speed passenger, and freight customer. Research that evaluated the feasibility and 35 likelihood of cooperation based on characteristics of each entity in California would be 36 beneficial as it would identify less-than-obvious institutional synergies. Currently, MIT's 37 Regional Transportation/High-speed Rail group is researching stakeholder analysis on the 38 Northeast Corridor. This research could be expanded into a broad evaluation tool for stakeholder 39 willingness to cooperate. Another potential avenue of research would look at how the Japanese 40 model could be exported to California. Unlike California, Japan's institutional structure is fully 41 integrated. Each of the four "JR" companies that operate high-speed service, operate commuter 42 rail service as well. Timed transfers are commonplace and on-time performance is high, and operations on the system level are profitable. This would reduce the complexity of capacity 43 44 allocation as well as challenges associated with revenue sharing interlining and platform 45 compatibility. However, it would require local authorities to cede control to a state agency; some politicians and constituents might be wary of this prospect. 46

1 2 The high-speed line from San Francisco to Los Angeles has a price tag of \$68 billion. 3 The CHSRA's business model depends on over half of that money—\$37 billion—coming from a 4 private operator bidding for a concession contract after the initial operating section from Merced 5 to Burbank operates profitably. To that end, a strong commuter rail network is essential for an 6 effective HSR network. One of the challenges with a blended system is passenger fare revenue 7 sharing, especially between a private operator and a public agency. For example, if Caltrain 8 transports a high-speed rail passenger who came from Fresno between San Jose and San 9 Francisco, what share of that total fare revenue should Caltrain receive? The degree of 10 complexity that the CHSRA is discussing in terms of interlining and through-ticketing does not yet exist in the U.S. rail market. Airlines already practice some form of fare proration between 11 12 operators in offering code share flights, but this is between two private companies. Research that 13 identifies some of the institutional and regulatory challenges of cooperating with a private for-14 profit operator would be useful and valuable for both the CHSRA and its public agency partners. 15 Vehicle floor height compatibility and interline-ticketing can alleviate some capacity issues, but 16 most importantly, coordination is necessary to integrate operations on both a spatial and temporal 17 level. 18

19 Finally, the choice to use a blended approach stemmed from the fact that the CHSRA 20 faced a budget constraint. Should the current planned levels of rail capacity prove insufficient, 21 the California agencies, need to ensure a path for capacity improvements. A private investor will 22 demand that the voters of the state subsidize these risks. To this end, the CHSRA and local 23 commuter rail agencies should collectively plan for future capacity improvements including land 24 purchase and division of future capital expenditures. Capacity constraints at one end of the line 25 impact the performance of the entire California rail network. It is a classic systems issue, 26 balancing suboptimization and political and cost realities. 27

### 1 **REFERENCES**

- California Legislative Assembly. *Proposition 1a.* 2008 *California Secretary of State Alex Padilla*. http://vig.cdn.sos.ca.gov/2008/general/pdf-guide/ suppl-complete-guide.pdf.
   Accessed May 15, 2015.
- 5 2. California High-Speed Rail Business Plan. 2014.
  6 http://www.hsr.ca.gov/docs/about/business\_plans/BPlan\_2014\_Business\_Plan\_Final.pdf.
  7 Accessed May 13, 2015.
- 8 3. Meyer, M.D., et al. Collaboration: The key to success in transportation. *Transportation* 9 *Research Record: Journal of the Transportation Research Board, No. 1924.1*
- Transportation Research Board of the National Academies, Washington, D.C., 2005, pp.
  153-162.
- Clever, R. Falling Through the Cracks: The Last Mile Applying Best Practices to the San Francisco to San Jose Section of the California High-Speed Rail System. *Transportation Research Record: Journal of the Transportation Research Board, No. 13-1790.*
- 15 Transportation Research Board of the National Academies, Washington, D.C., 2013.
- Fox, J., et al. Capacity Modeling Guidebook for Shared-use Passenger and Freight Rail Operations. No. Project 08-86. 2014.
- Peña-Alcaraz, M. Analysis of Capacity Pricing and Allocation Mechanisms in Shared
   Railway Systems. Diss. Massachusetts Institute of Technology, 2015
- Leister, U.C. Development of an Innovative Rail Network Concept for California. Diss.
   Swiss Federal Institute of Technology, 2011
- Maxwell, R.R. Intercity rail fixed-interval, timed-transfer, multihub system: Applicability
   of the Integraler Taktfahrplan Strategy to North America. *Transportation Research Record: Journal of the Transportation Research Board, No. 1691.1* Transportation
   Research Board of the National Academies, Washington, D.C., 1999, pp. 1-11.
- 26 9. Kasuya, S. *High-speed rail commuting in the United States: a case study in California*.
  27 Diss. Massachusetts Institute of Technology, 2005.
- Caltrain. Final Environmental Impact Report--Peninsula Corridor Electrification
   Project. Volume 1. PCJPB, 2009.
   http://www.caltrain.com/Assets/Peninsula+Rail+Program/Electrification+2025/.
- 31 Accessed May 16, 2015.
- Caltrain / HSR Blended Service Plan Operations Considerations Analysis. San
   Francisco: LTK Engineering Services, 2013. Caltrain Modernization Program.
   <a href="http://www.caltrain.com/Assets/Caltrain+Modernization+Program/Blended+System/">http://www.caltrain.com/Assets/Caltrain+Modernization+Program/Blended+System/</a>
   Caltrain-HSR+Blended+Service+Plan+Ops-Con-Report.pdf>. Accessed May 13, 2015.
- Califain-HSR+Blended+Service+Plan+Ops-Con-Report.pdf>. Accessed May 15, 2015.
   Port of Redwood City. \$2 Million Track Upgrade Assists Port Businesses. Nov. 2009. http://www.redwoodcityport.com/p7iq/html/TrackImprove\_pressrelease.htm. Accessed May 6, 2015.
- 39 13. Peninsula Corridor Joint Powers Board. 1991 Trackage Rights Agreement.
- 40 http://www.tillier.net/stuff/caltrain\_uprr\_trackage\_rights.pdf. Accessed July 1, 2015
- 41 14. Westrom, R.J. *The agglomerative role of transportation investment: a comparative*42 *analysis of Portuguese and American high-speed rail proposals*. Diss. Massachusetts
  43 Institute of Technology, 2014. http://web.mit.edu/hsr-group/
- 44
- 45

- 6 16. 2010 Service Planning Methodology. San Francisco: Parsons Brinckerhoff, 2010.
  7 CHSRA. http://www.hsr.ca.gov/docs/about/business\_plans/ BPlan\_2010/AppedixK.
  8 Accessed May 14, 2015.
- 9 17. Caltrans. 2013 California State Rail Plan. 2013 Legislative session. Sacramento:
  10 California State Transportation Agency, 2013. California Department of Transportation.
  11 http://californiastaterailplan.dot.ca.gov/docs/Final\_Copy\_2013\_CSRP.pdf. Accessed
  12 May 13, 2015.
- 18. Levy, Sam Capacity Challenges on the California High-Speed Rail Shared Corridors:
   14 How Local Decisions Have Statewide Impacts. Diss. Massachusetts Institute of
- 15 Technology, 2014. http://web.mit.edu/hsr-group/